RESOLUTION NO.	6108	
----------------	------	--

#### A RESOLUTION ACCEPTING THE FOLLOWING EASEMENT:

#### **Grantor**

#### <u>Purpose</u>

Robert L. Farmer and Lynda G. Farmer

A 10-foot wide water line easement across Tax Lot 10S03W31CD01300 as part of WL-12-01, Shady Lane, south of Dogwood Lane, water line replacement

NOW, THEREFORE, BE IT RESOLVED by the Albany City Council that it does hereby accept this easement.

DATED AND EFFECTIVE THIS 14<sup>TH</sup> DAY OF MARCH 2012.

ATTESTA

Deputy City Clerk

City of Albany - Public Works Department

#### EASEMENT FOR PUBLIC UTILITIES AND ACCESS

#### WITNESSETH:

That for and in consideration of the total compensation to be paid by the City, the grantor has this day bargained and sold and by these presents does bargain, sell, convey, and transfer unto the City of Albany, an easement and right-of-way, including the right to enter upon the real property hereinafter described, and to maintain and repair public utilities for the purpose of conveying public water services over, across, through, and under the lands hereinafter described, together with the right to excavate and refill ditches and/or trenches for the location of the said public utilities and the further right to remove trees, bushes, under-growth, and other obstructions interfering with the location and maintenance of the said public utilities.

This agreement is subject to the following terms and conditions:

- The right-of-way hereby granted consists of:
   See legal description on attached Exhibit A and maps on attached Exhibits B and C.
- 2. The permanent easement described herein grants to the City, and to its successors, assigns, authorized agents, or contractors, the perpetual right to enter upon said easement at any time that it may see fit, for construction, maintenance, evaluation and/or repair purposes.
- 3. The easement granted is in consideration of \$270.00, receipt of which is acknowledged by the Grantor, and in further consideration of the public improvements to be placed upon said property and the benefits grantors may obtain therefrom.
- 4. The Grantor does hereby covenant with the City that they are lawfully seized and possessed of the real property above-described and that they have a good and lawful right to convey it or any part thereof and that they will forever warrant and defend the title thereto against the lawful claims of all persons whomsoever.
- 5. Upon performing any maintenance, the City shall return the site to original or better condition.
- 6. No permanent structure shall be constructed on this easement.

IN WITNESS WHEREOF, the Grantor has hereunto fixed their hand and seal the day and year written below.


GRANTORS:  Robert L. Farmer	Lynda G. Farmer
STATE OF OREGON ) County of Lini ) ss. City of Albany )	STATE OF OREGON ) County of Linn ) ss. City of Albany )
The foregoing instrument was acknowledged before me this 17 day of Januard, 2012, by Robert L. Farmer as his voluntary act and deed.  OFFICIAL SEAL MELISSA ELLEN STEINER NOTARY PUBLIC - OREGON COMMISSION NO. 445046 MY COMMISSION EXPIRES DECEMBER 13, 2013	The foregoing instrument was acknowledged before me this 17 day of January, 2012 by Lynda G. Farmer as her voluntary act and deed.  OFFICIAL SEAL  MELISSA ELLEN STEINER NOTARY PUBLIC - OREGON COMMISSION NO. 445046 MY COMMISSION EXPIRES DECEMBER 13, 2013
My Commission Expires: 12-13-2013	Notary Public for Oregon My Commission Expires: 12-13-2013
CITY OF ALBANY:  STATE OF OREGON ) County of Linn ) ss. City of Albany )	nij commoniu <u>ju ju ju</u>
I, Wes Hare, as City Manager of the City of, do hereby accept on behalf of the City thereof this day of	of Albany, the above instrument pursuant to the terms
OFFICIAL SEAL MARY A DIBBLE NOTARY PUBLIC - OREGON COMMISSION NO. 434237 MY COMMISSION EXPIRES DECEMBER 5, 2012	City Manager  ATTEST:  Mary & Dubble  City Clerk

### Exhibit A

#### Legal Description for water easement

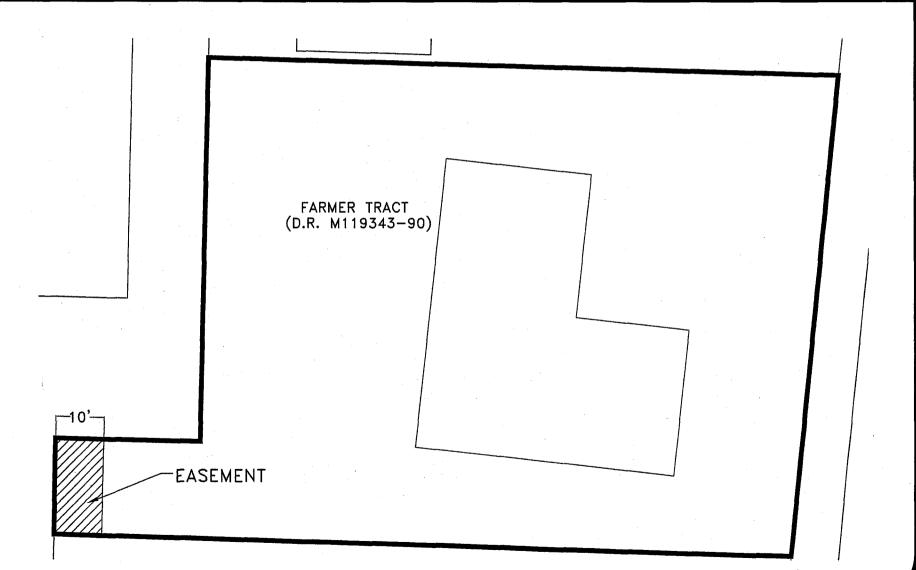
A ten foot wide water easement lying over the westernmost 10 feet of the property conveyed to Robert L. Farmer and Lynda G. Farmer by deed recorded in Benton County, Oregon deed records M119343-90, in the SW 1/4 Section 31, T10South, R3West, Willamette Meridian, City of Albany, Benton County, Oregon, more particularly described as follows;

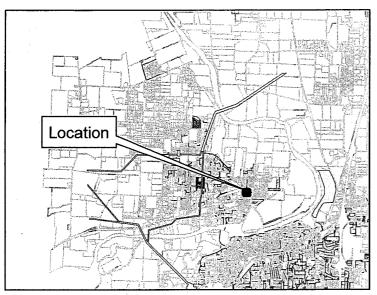
A 10 foot wide by 19.9 foot long strip lying in the extreme southwest corner of said Farmer Tract. As shown on the attached maps labeled Exhibit B and Exhibit C, attached hereto and made a part hereof this description.



# EXHIBIT B PUBLIC WATER LINE EASEMENT T10S R3W SEC 31CD TL1300







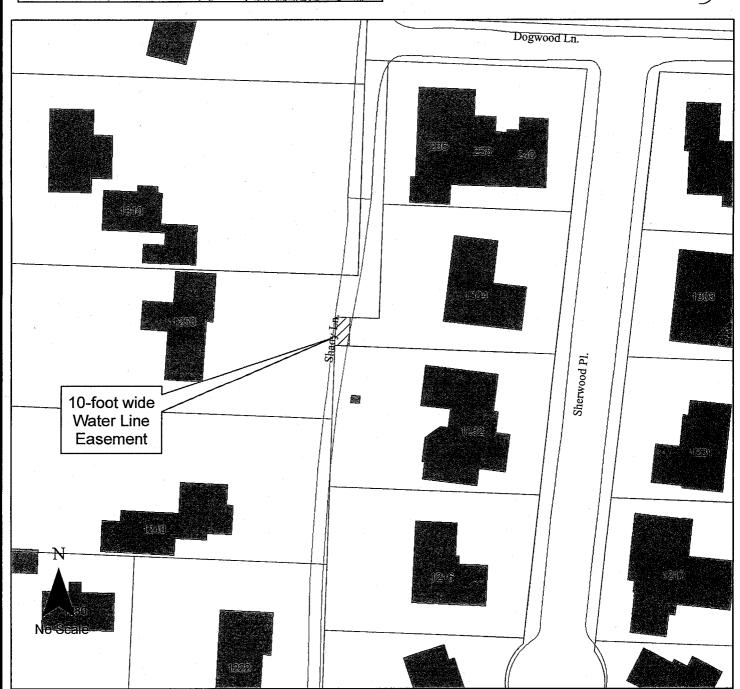
# **EXHIBIT C**

## 10S03W31CD01300

A 10-foot wide water line easement across Tax Lot 10S03W31CD01300 as part of WL-12-01, Shady Lane, south of Dogwood Lane, water line replacement.



Geographic Information Services



RECORDING COVER SHEET (Please Print or Type)

This cover sheet was prepared by the person presenting the instrument for recording. The information on this sheet is a reflection of the attached instrument and was added for the purpose of meeting first page recording requirements in the State of Oregon, ORS 205.234, and does NOT affect the instrument.

BENTON COUNTY,	OREGON	2012-	489481
DE-EAS			42:05 AM
Cnt=1 Stn=5 MR \$30.00 \$11.00 \$17.0			\$88.00
00235923201204	8948100600	68	inity čan
i, James V. Morales, County County, Oregon, certify the			
identified herein was record			

James V. Morales - County Clerk

**AFTER RECORDING RETURN TO:** 

City of Albany Recorder		
PO Box 490		
Albany, OR 97321		

All Tax Statements Should Be Sent To:

#### **Exempt**

- 1. Name/Title of Transaction by ORS 205.234 (a)
  - Easement for Public Utilities and Access
- 2. Grantor/Direct Party required by ORS 205.125(1)(b) and ORS 205.160

Robert L. Farmer and Lynda G. Farmer

1304 Sherwood Place NW

Albany OR 97321

- 3. Grantee/Indirect Party required by ORS 205.125(1)(a) and ORS 205.160
  - City of Albany
- 4. True and Actual Consideration (if there is one), ORS 93.030

\$270