# RECORDING COVER SHEET (Please Print or Type)

This cover sheet was prepared by the person presenting the instrument for recording. The information on this sheet is a reflection of the attached instrument and was added for the purpose of meeting first page recording requirements in the State of Oregon, ORS 205.234, and does NOT affect the instrument.

| BENTON COUNTY, OREGON                              | 2010-471724          |
|----------------------------------------------------|----------------------|
| DE-DD 10/29/                                       | /2010 03:46:32 PM    |
| Cnt=1 Stn=9 PO \$30.00 \$11.00 \$17.00 \$10.00 \$2 | 600.00               |
|                                                    |                      |
| \$30.00 \$11.00 \$17.00 \$1                        |                      |
| 00208747201004717240060                            |                      |
| 00208/4/201004/1/240000                            | in the second second |

 James V. Morales, County Clerk for Benton County, Oregon, certify that the instrument identified herein was recorded in the Clerk records.

James V. Morales - County Clerk

## AFTER RECORDING RETURN TO:

| City of Albany Recorder |  |
|-------------------------|--|
| PO Box 490              |  |
| Albany, OR 97321        |  |

All Tax Statements Should Be Sent To:

### **EXEMPT**

1. Name/Title of Transaction - by ORS 205.234 (a)

# **DEDICATION DEED**

2. Grantor/Direct Party - required by ORS 205.125(1)(b) and ORS 205.160

# VICTOR L. WRIGHT TRUST

3. Grantee/Indirect Party - required by ORS 205.125(1)(a) and ORS 205.160

### CITY OF ALBANY

4. True and Actual Consideration (if there is one), ORS 93.030

\$1.00

### DEDICATION DEED

KNOW ALL MEN BY THESE PRESENTS, that, the Victor L. Wright Trust, hereinafter referred to as the Grantor, does dedicate to the City of Albany for street and utility right-of-way purposes, all that real property situated in Benton County, State of Oregon, described as follows:

See legal description on attached Exhibit A, and maps on attached Exhibits B and C. Exhibits A, B, and C are attached herewith and made a part hereof this agreement.

and covenants that the Grantor is the owner of the above described property free of all encumbrances save and except reservations in patents and easements of record, and will warrant and defend the same against all persons who may lawfully claim the same.

The deed granted herein is in consideration of \$1.00, receipt of which is acknowledged by the Grantor, and in further consideration of the public improvements to be placed upon said property and the benefits grantors may obtain therefrom. Nothing herein shall reduce or limit grantors obligation to pay any costs or assessments which may result from the improvements.

IN WITNESS WHEREOF, the Grantor has hereunto affixed their signature this Uthay of July, 2010.

GRANTOR: Victor L. Wright Trust

Victor I whight Truste STATE OF OREGON ) County of Linn ss. City of Albany Victor L. Wright Trust, as his/her voluntary act and deed. Notary Public for the State of Oregon My Commission Expires: CITY OF ALBANY: STATE OF OREGON County of Linn ) ss. City of Albany I, Wes Hare as City Manager of the City of Albany, Oregon, pursuant to Resolution Number 5952 do hereby accept on behalf of the City of Albany, the above instrument pursuant to the terms thereof this 22 day of October, 2010.

OFFICIAL SEAL

MARY A DIBBLE

NOTARY PUBLIC - OREGON

COMMISSION NO. 434237

MY COMMISSION EXPIRES DECEMBER 5, 2012

CINDY L HURST

NOTARY PUBLIC-OREGON

COMMISSION NO. 427903

MY COMMISSION EXPIRES JUNE 6, 2012

Deputy City Clerk J. Dubble

City Manager

ATTEST:

Engineers • Planners • Surveyors

## Right-of-Way Dedication

Dover Lane NW
Located in
Albany, Oregon

A portion of that Victor L. Wright Trust Tract described by Deed recorded in Document Number M-452500-09 in the Benton County, Oregon Deed Records said portion being more particularly described as follows:

Beginning at a point on the west line of said Victor L. Wright Trust Tract that is South 00°25'04" East 10.00 feet from a 5/8 inch rod at the southeast corner of Tract "A" of "BENTON WOODS", a subdivision recorded in Benton County, Oregon; thence North 87°06'13" East 40.07 feet; thence North 89°57'55" East 10.00 feet; thence South 78°47'10" East 61.52 feet to a point on the south line of said Victor L. Wright Trust Tract; thence South 89°57'55" West 110.29 feet to the southwest corner of said Victor L. Wright Trust Tract; thence North 00°25'04" Wet 10.00 feet to the Point of Beginning.

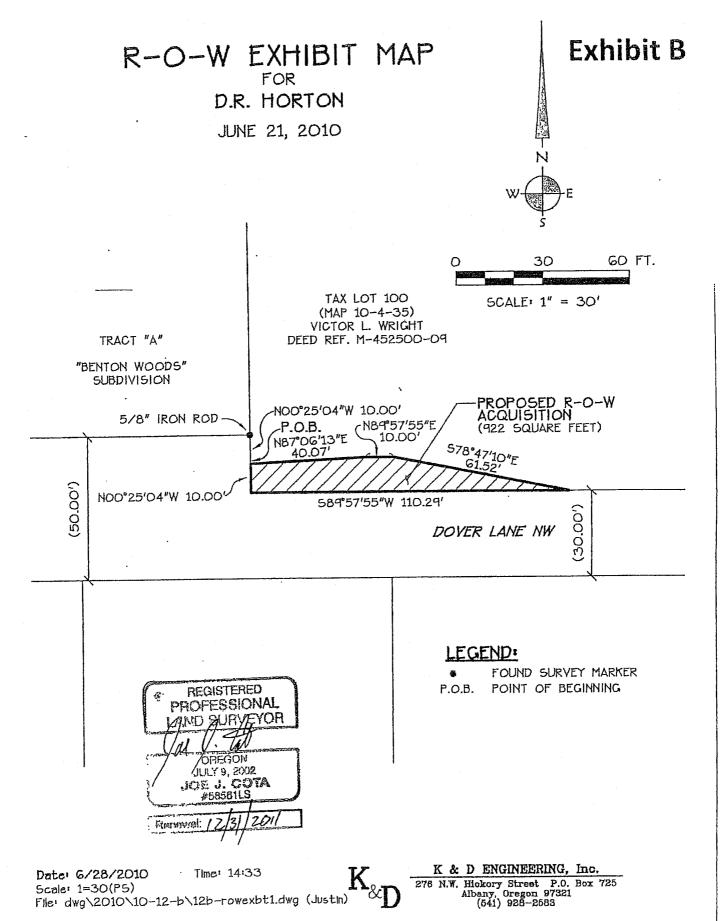
Basis of Bearings was established by said "BENTON WOODS" subdivision.

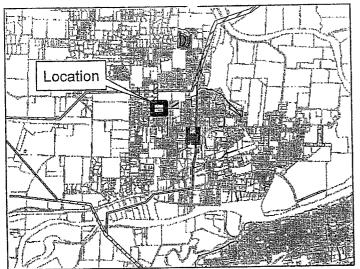
End Description.

REGISTERED
PROFESSIONAL
DANID SURVEYOR
OFFICIAL
OFFICIAL
PS8581LS

Reneval: 12/31/2011

Benton Wood R-O-W Dedication #2 File:titan/projects/10-12-b/surveying/documents/r-o-w dedication #2.doc By: JJC 06-21-10





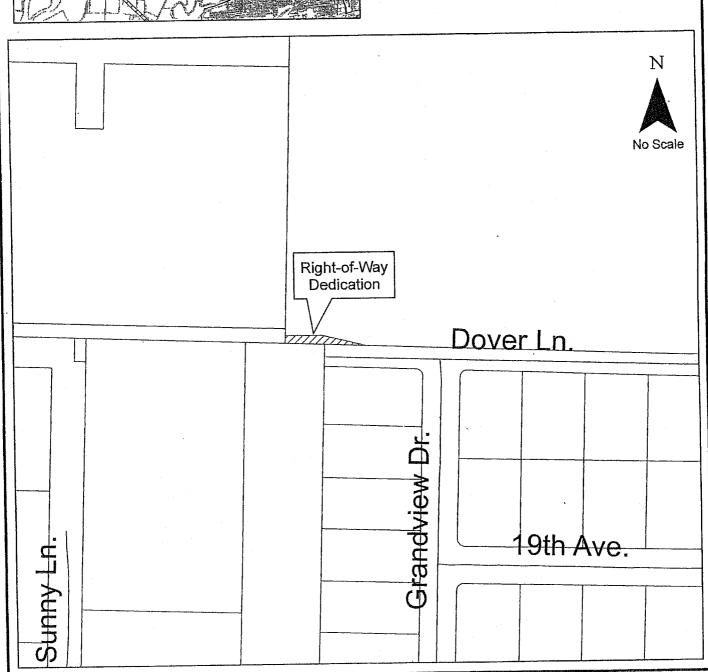
# **EXHIBIT C**

### 10SO4W35 00100

A variable width right-of-way dedication for Dover Lane as part of the Benton Woods development.



Geographic Information Services



## RESOLUTION NO. 5952

### A RESOLUTION ACCEPTING THE FOLLOWING RIGHT-OF-WAY DEDICATION DEED:

Grantor

**Purpose** 

Victor L. Wright Trust

Right-of-way dedication for Dover Lane as part of the Benton Woods Development

NOW, THEREFORE, BE IT RESOLVED by the Albany City Council that it does hereby accept this right-of-way dedication deed.

DATED AND EFFECTIVE THIS 13TH DAY OF OCTOBER 2010.

Mayor

ATTEST:

City Clerk

#### DEDICATION DEED

KNOW ALL MEN BY THESE PRESENTS, that, the Victor L. Wright Trust, hereinafter referred to as the Grantor, does dedicate to the City of Albany for street and utility right-of-way purposes, all that real property situated in Benton County, State of Oregon, described as follows:

See legal description on attached Exhibit A, and maps on attached Exhibits B and C. Exhibits A, B, and C are attached herewith and made a part hereof this agreement.

and covenants that the Grantor is the owner of the above described property free of all encumbrances save and except reservations in patents and easements of record, and will warrant and defend the same against all persons who may lawfully claim the same.

The deed granted herein is in consideration of \$1.00, receipt of which is acknowledged by the Grantor, and in further consideration of the public improvements to be placed upon said property and the benefits grantors may obtain therefrom. Nothing herein shall reduce or limit grantors obligation to pay any costs or assessments which may result from the improvements.

IN WITNESS WHEREOF, the Grantor has hereunto affixed their signature this What day of July, 2010.

GRANTOR: Victor L. Wright Trust Muster & Wingit Trustu Trustee STATE OF OREGON ) County of Linn ss. City of Albany The foregoing instrument was acknowledged before me this life day of Jinh, 2010, by Victor L. Wight, trustee of the Victor L. Wright Trust, as his/her voluntary act and Notary Public for the State of Oregon My Commission Expires: CITY OF ALBANY: STATE OF OREGON County of Linn ) ss. City of Albany I, Wes Hare as City Manager of the City of Albany, Oregon, pursuant to Resolution Number 5952 do hereby accept on behalf of the City of Albany, the above instrument pursuant to the terms thereof this day of \_\_\_\_\_\_, 2010.

OFFICIAL SEAL CINDY L HURST

NOTARY PUBLIC-OREGON

COMMISSION NO. 427903
MY COMMISSION EXPIRES JUNE 6, 2012

City Manager

ATTEST:

City Clerk

Engineers • Planners • Surveyors

## Right-of-Way Dedication

Dover Lane NW Located in Albany, Oregon

A portion of that Victor L. Wright Trust Tract described by Deed recorded in Document Number M-452500-09 in the Benton County, Oregon Deed Records said portion being more particularly described as follows:

Beginning at a point on the west line of said Victor L. Wright Trust Tract that is South 00°25'04" East 10.00 feet from a 5/8 inch rod at the southeast corner of Tract "A" of "BENTON WOODS", a subdivision recorded in Benton County, Oregon; thence North 87°06'13" East 40.07 feet; thence North 89°57'55" East 10.00 feet; thence South 78°47'10" East 61.52 feet to a point on the south line of said Victor L. Wright Trust Tract; thence South 89°57'55" West 110.29 feet to the southwest corner of said Victor L. Wright Trust Tract; thence North 00°25'04" Wet 10.00 feet to the Point of Beginning.

Basis of Bearings was established by said "BENTON WOODS" subdivision.

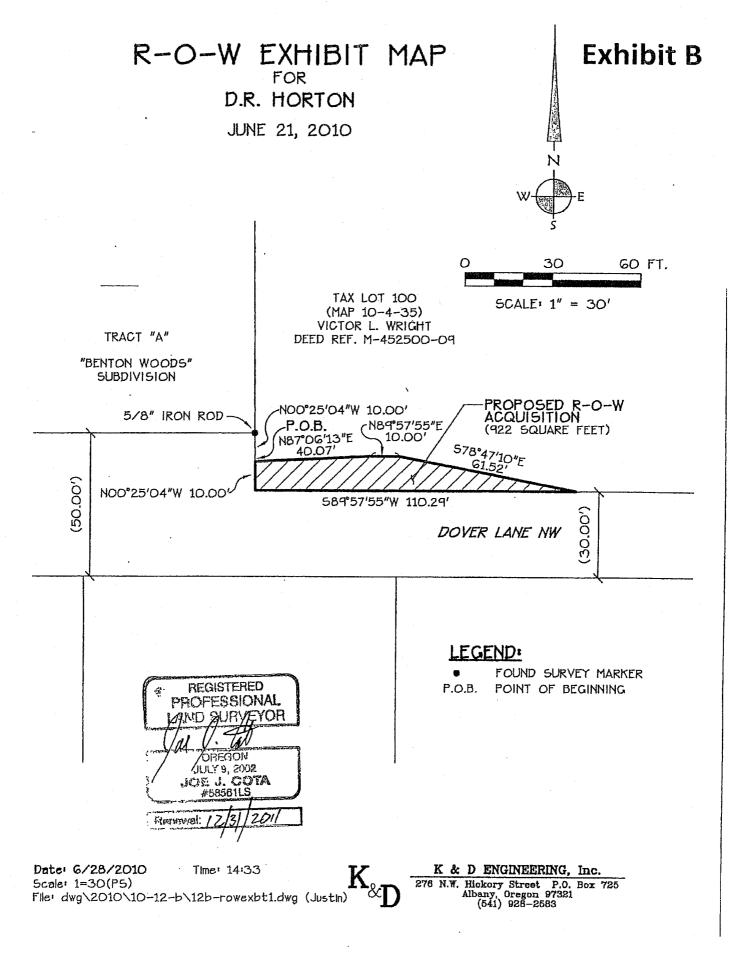
End Description.

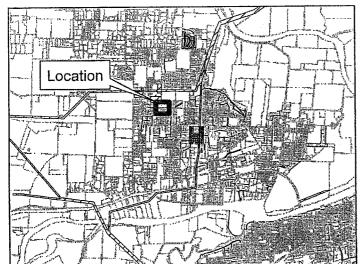
REGISTERED PROFESSIONAL DAND SURVEYOR

> 08F60R 11119, 2002 140H: J. 15**0TA** #58581LS

Renewal: /2/31/2011

Benton Wood R-O-W Dedication #2
File:titan/projects/10-12-b/surveying/documents/r-o-w dedication #2.doc
By: JJC
06-21-10





# **EXHIBIT C**

## 10SO4W35 00100

A variable width right-of-way dedication for Dover Lane as part of the Benton Woods development.



Geographic Information Services

