RESOLUTION NO. 5938

A RESOLUTION ACCEPTING THE FOLLOWING RIGHT-OF-WAY DEDICATION:

Grantors

Purpose

Jacksons Food Stores, Inc.

A variable width street and utility right-of-way dedication deed on Maple Leaf Avenue as part of the SmartCentres/Wal-Mart development.

NOW, THEREFORE, BE IT RESOLVED by the Albany City Council that it does hereby accept this right-of-way dedication.

DATED AND EFFECTIVE THIS 11TH DAY OF AUGUST 2010.

ATTEST:

After Recording Return to: City Manager City of Albany P.O. Box 490 Albarty, OR 97321-0144

Space above reserved for County Recording information

RIGHT-OF-WAY DEDICATION

KNOW ALL MEN BY THESE PRESENTS, that JACKSONS FOOD STORES, INC., a Nevada corporation, hereinafter called "Grantor," hereby dedicates to the CITY OF ALBANY, an Oregon Municipal Corporation, hereinafter called "City" for right-of-way purposes, portions of that real property situated in Linn County, Oregon, conveyed to Grantor by deed recorded on November 3, 2006 as Fee No. 2006-26997 in the Linn County, Oregon deed records, and being more particularly described as follows:

RIGHT-OF-WAY, more particularly described in the attached "EXHIBIT A" legal description and shown on the attached map labeled "EXHIBIT B".

Grantor covenants that it is lawfully seized and possessed of the real property above described and that it has a good and lawful right to convey it or any part thereof and that it will forever warrant and defend the same against all persons who may lawfully claim the same.

The right-of-way dedicated herein is in consideration of \$1.00, receipt of which is acknowledged by Grantor, and in further consideration of the public improvements to be placed upon said property and the benefits Grantor may obtain therefrom.

IN WITNESS WHEREOF, Grantor has hereunto fixed its hand and seal the day and year written below.

[signatures on following page]

GRANTOR:	CITY OF ALBANY:
By: Name: JOHN D. JACKSON	STATE OF OREGON) County of Linn) ss. City of Albany)
Its:	I, Wes Hare as City Manager of the City of Albany Oregon, pursuant to Resolution Number 5938 dhereby accept on behalf of the City of Albany, the above instrument pursuant to the terms thereof the day of August 2008.2010.
Notary Public for	City Recorder OFFICIAL SEAL MARGARET LANGWELL NOTARY PUBLIC - OREGON COMMISSION NO. 431892 MY COMMISSION EXPIRES SEPTEMBER 2, 2012

Exhibit "A"

LEGAL DESCRIPTION
ALBANY SMART CENTERS (FPS8969)
RIGHT-OF-WAY DEDICATION
July 23, 2010
Page 1 OF 2

A portion of that tract of land described in Deed Document No. 2006-26997, Linn County Deed Records, located in the southeast quarter of Section 9, Township 11 South, Range 3 West, Willamette Meridian, City of Albany, Linn County, Oregon, being more particularly described as follows:

Commencing at a 5/8" iron rod with yellow plastic cap marked "JIM UDELL RLS 1366", per County Survey Number 22,245, Linn County Survey Records at the intersection of the southerly Right-of-Way line of Santiam Highway SE (U.S. Hwy No. 20) (being variable in width) and the westerly line of said tract described in Deed Document No. 2006-26997; Thence along said westerly line South 01°29'03" East, 390.58 feet to the southerly line of said tract; Thence along said southerly line North 89°07'20" East, 61.94 feet to the Point of Beginning; Thence continuing along said southerly line North 89°07'20" East, 157.97 feet to the easterly line of said tract; Thence along said easterly line North 01°29'03" West, 87.90 feet to a point of non-tangential 436.00 foot radius curve to the left (the center of which bears South 18°12'05" East, 436.00 feet); Thence along said curve to the left, through a central angle of 23°49'17" an arc distance of 181.27 feet (the chord of which bears South 59°53'16" West, 179.97 feet) to the Point of Beginning.

Contains 8,071 square feet or 0.185 acres, more or less.

The attached Exhibit "B" entitled "RIGHT-OF-WAY DEDICATION" is made a part hereof.

PROFESSIONAL LAND SIFFEYOR

MIGHAND SIFFEYOR

MIGHAND SIFFEYOR

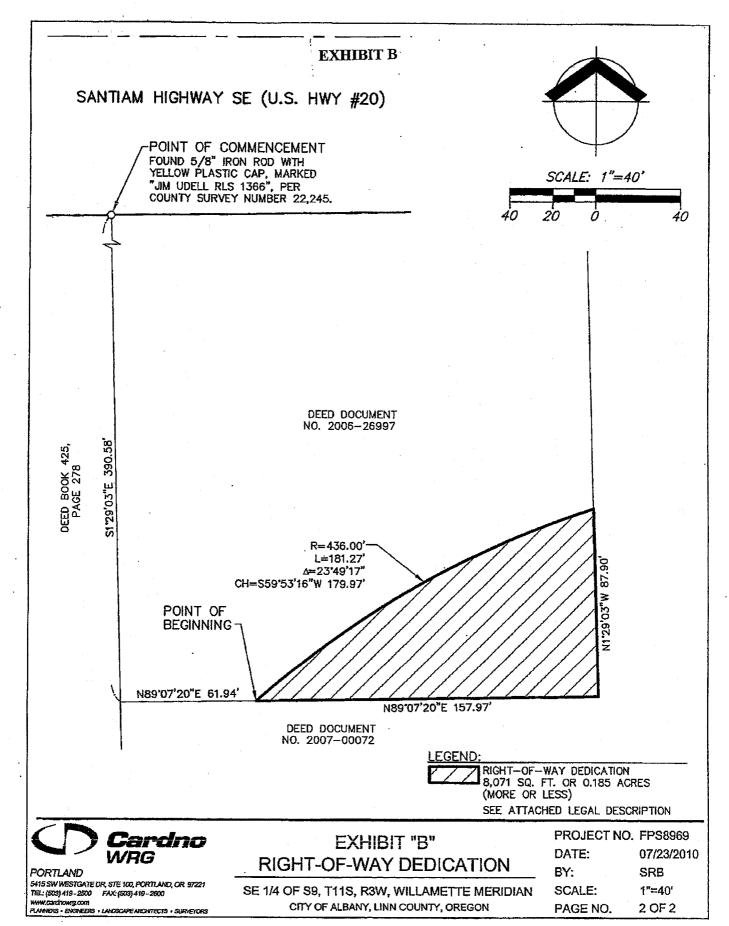
MIGHAND SIFFEYOR

AUY 13, 2004

SAMANTHA R. BAMBOO

61803L8

Zenews 12.31.11



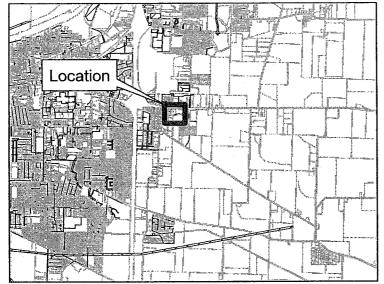


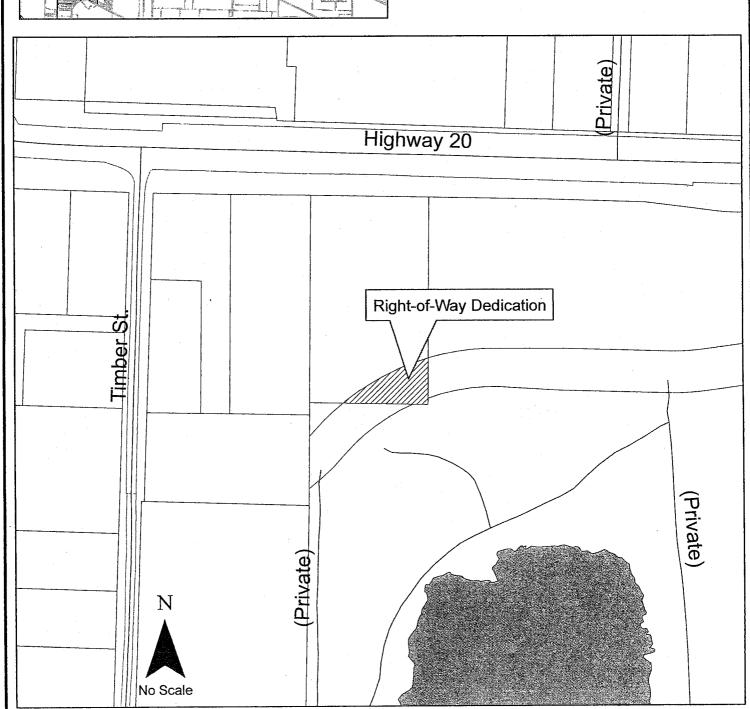
EXHIBIT C

11SO3W09D 00201

A variable width street and utility right-of-way dedication deed on Maple Leaf Avenue as part of the SmartCenters/Wal-Mart development.



Geographic Information Services



Recording Cover Sheet All Transactions, ORS: 205.234	LINN COUNTY, OREGON 2010-13418 E-ROW Cnt=1 Stn=1 COUNTER 08/20/2010 08:39:04 AM
	\$30.00 \$11.00 \$15.00 \$9.00 \$10.00 \$75.00
After Recording Return To:	00141212201000134180060067
City of Albany City Clerk	I, Steve Druckenmiller, County Clerk for Linn County, Oregon, certify that the instrument identified herein was recorded in the Clerk records.
PO Box 490	Steve Druckenmiller - County Clerk
Albany, OR 97321	
All Tax Statements Should Be Sent To:	
City of Albany - Exempt	
1. Name/Title of Transaction - by ORS 205.234 (a)	
RIGHT-OF-WAY DEDICATION	
2. Grantor/Direct Party - required by ORS 205.125	5(1)(b) and ORS 205.160
JACKSONS FOOD STORES, INC.	
3. Grantee/Indirect Party - required by ORS 205.12	25(1)(a) and ORS 205.160
CITY OF ALBANY	
4. True and Actual Consideration (if there is one),	ORS 93.030

\$1.00

LINN COUNTY

After Recording Return to: City Manager City of Albany P.O. Box 490 Albary, OR 97321-0144

Space above reserved for County Recording information

RIGHT-OF-WAY DEDICATION

KNOW ALL MEN BY THESE PRESENTS, that JACKSONS FOOD STORES, INC., a Nevada corporation, hereinafter called "Grantor," hereby dedicates to the CITY OF ALBANY, an Oregon Municipal Corporation, hereinafter called "City" for right-of-way purposes, portions of that real property situated in Linn County, Oregon, conveyed to Grantor by deed recorded on November 3, 2006 as Fee No. 2006-26997 in the Linn County, Oregon deed records, and being more particularly described as follows:

RIGHT-OF-WAY, more particularly described in the attached "EXHIBIT A" legal description and shown on the attached map labeled "EXHIBIT B".

Grantor covenants that it is lawfully seized and possessed of the real property above described and that it has a good and lawful right to convey it or any part thereof and that it will forever warrant and defend the same against all persons who may lawfully claim the same.

The right-of-way dedicated herein is in consideration of \$1.00, receipt of which is acknowledged by Grantor, and in further consideration of the public improvements to be placed upon said property and the benefits Grantor may obtain therefrom.

IN WITNESS WHEREOF, Grantor has hereunto fixed its hand and seal the day and year written below.

[signatures on following page]

GRANTOR:	CITY OF ALBANY:
JACKSONS FOOD STORES, INC., a Nevada corporation By: Name: Dello D. JACKSON	STATE OF OREGON) County of Linn) ss. City of Albany)
Name: $OHR IS SHCKSON$ Its: CES Date: $I/IO/OB$	I, Wes Hare as City Manager of the City of Albany, Oregon, pursuant to Resolution Number 5938 do hereby accept on behalf of the City of Albany, the
STATE OF Idaho) County of Qda ss. City of	above instrument pursuant to the terms thereof this day of August 2008.2010.
The foregoing instrument was acknowledged before me this (64hday of November 2008, by John Jackson, as his voluntary act and deed.	City Manager
	ATTEST:
Canthia BusiNF	City Recorder Cavaguell
Notary Public for	OFFICIAL SEAL MARGARET LANGWELL NOTARY PUBLIC - OREGON COMMISSION NO. 431892 MY COMMISSION EXPIRES SEPTEMBER 2, 2012

Exhibit "A"

LEGAL DESCRIPTION
ALBANY SMART CENTERS (FPS8969)
RIGHT-OF-WAY DEDICATION
July 23, 2010
Page 1 OF 2

A portion of that tract of land described in Deed Document No. 2006-26997, Linn County Deed Records, located in the southeast quarter of Section 9, Township 11 South, Range 3 West, Willamette Meridian, City of Albany, Linn County, Oregon, being more particularly described as follows:

Commencing at a 5/8" iron rod with yellow plastic cap marked "JIM UDELL RLS 1366", per County Survey Number 22,245, Linn County Survey Records at the intersection of the southerly Right-of-Way line of Santiam Highway SE (U.S. Hwy No. 20) (being variable in width) and the westerly line of said fract described in Deed Document No. 2006-26997; Thence along said westerly line South 01°29'03" East, 390.58 feet to the southerly line of said tract; Thence along said southerly line North 89°07'20" East, 61.94 feet to the Point of Beginning; Thence continuing along said southerly line North 89°07'20" East, 157.97 feet to the easterly line of said tract; Thence along said easterly line North 01°29'03" West, 87.90 feet to a point of non-tangential 436.00 foot radius curve to the left (the center of which bears South 18°12'05" East, 436.00 feet); Thence along said curve to the left, through a central angle of 23°49'17" an arc distance of 181.27 feet (the chord of which bears South 59°53'16" West, 179.97 feet) to the Point of Beginning.

Contains 8,071 square feet or 0.185 acres, more or less.

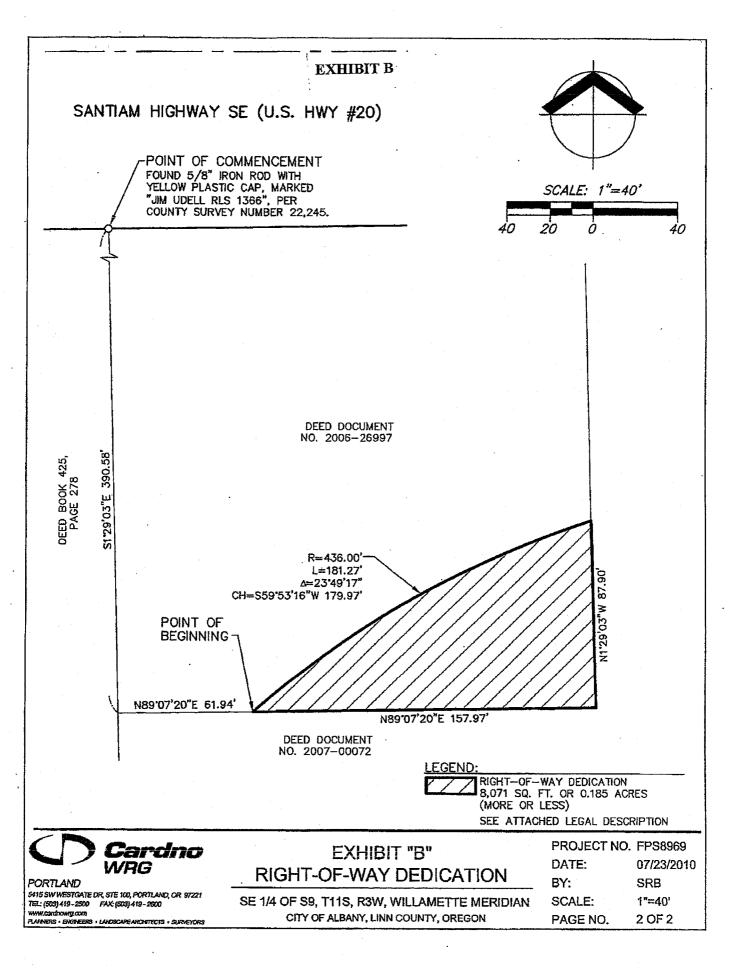
The attached Exhibit "B" entitled "RIGHT-OF-WAY DEDICATION" is made a part hereof.

T.23.10

REGISTERED
PROFESSIONAL
LAND SUFFEYOR

MIGHAN DICHLO
OREGON
ALY 13, 2004
SMEANTHA R. BIANCO
0180318

Zentws 12.31.11



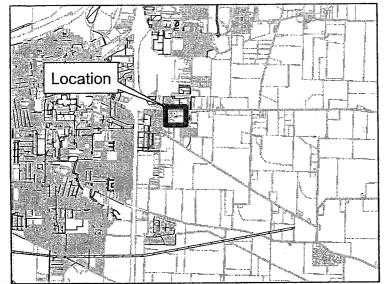


EXHIBIT C

11SO3W09D 00201

A variable width street and utility right-of-way dedication deed on Maple Leaf Avenue as part of the SmartCenters/Wal-Mart development.



Geographic Information Services

