# RECORDING COVER SHEET (Please Print or Type)

This cover sheet was prepared by the person presenting the instrument for recording. The information on this sheet is a reflection of the attached instrument and was added for the purpose of meeting first page recording requirements in the State of Oregon, ORS 205.234, and does NOT affect the instrument.

BENTON COUNTY, DE-DD Cnt=1 Stn=9 PO			0-471 03:44:3	
\$30.00 \$11.00 \$17.0 00208743201004			\$: 	88.00
I, James V. Morales, Count	y Clerk for Bent	on	COUNTY CO	ماين

 James V. Morales, County Clerk for Bentol County, Oregon, certify that the instrument identified herein was recorded in the Clerk records.

James V. Morales - County Clerk



## AFTER RECORDING RETURN TO:

City of Albany Recorder		
PO Box 490	-	<u>-</u>
Albany, OR 97321		

All Tax Statements Should Be Sent To:

### **EXEMPT**

1. Name/Title of Transaction - by ORS 205.234 (a)

### **DEDICATION DEED**

2. Grantor/Direct Party - required by ORS 205.125(1)(b) and ORS 205.160

### D.R. HORTON INC

3. Grantee/Indirect Party - required by ORS 205.125(1)(a) and ORS 205.160

#### CITY OF ALBANY

4. True and Actual Consideration (if there is one), ORS 93.030

\$ 1.00

#### DEDICATION DEED

KNOW ALL MEN BY THESE PRESENTS, that, **D. R. Horton, Inc. – Portland, a Delaware Corporation,** hereinafter referred to as the Grantor, does dedicate to the City of Albany for street and utility right-of-way purposes, all that real property situated in Benton County, State of Oregon, described as follows:

See legal description on attached Exhibit A, and maps on attached Exhibits B and C. Exhibits A, B, and C are attached herewith and made a part hereof this agreement.

and covenants that the Grantor is the owner of the above described property free of all encumbrances save and except reservations in patents and easements and other items of record, and will warrant and defend the same against all persons who may lawfully claim the same.

The deed granted herein is in consideration of \$1.00, receipt of which is acknowledged by the Grantor, and in further consideration of the public improvements to be placed upon said property and the benefits grantors may obtain therefrom. Nothing herein shall reduce or limit grantors obligation to pay any costs or assessments which may result from the improvements.

IN WITNESS WHEREOF, the Grantor has hereunto affixed their signature this 6 day of 50 pt, 2010.

GRANTOR: D. R. Horton, Inc. - Portland, a Delaware Corporation

**Delaware Corporation** Luker - Dix, Pres + V. Pres. STATE OF OCCAOUL) County of Washingtons City of Portland) The foregoing instrument was acknowledged before me this Notion day of September, 2010, by Jimmy Luker, Division President (name and title) a representative of D. R. Horton, Inc. - Portland, a Delaware Corporation, on behalf of D. R. Horton Inc. -Portland, a Delaware Corporation, as his/her voluntary OFFICIAL SEAL act and deed. **KELLIE JO CREASEY** NOTARY PUBLIC OREGON COMMISSION NO. 443505 MY COMMISSION EXPIRES OCTOBER 27, 2013 My Commission Expires:\_\_\_\_ CITY OF ALBANY: STATE OF OREGON County of Linn City of Albany I, Wes Hare, as City Manager of the City of Albany, Oregon, pursuant to Resolution Number 5951 do hereby accept on behalf of the City of Albany, the above instrument pursuant to the terms thereof this 22

City Manager

day of october, 2010.

ATTEST:

OFFICIAL SEAL

MARY A DIBBLE

NOTARY PUBLIC - OREGON

COMMISSION NO. 434237

MY COMMISSION EXPIRES DECEMBER 5, 2012

Deputy City Clerk J. Missle

G:\Legal\Dedication\DRHortonDover.DedicationDeed.doc

Engineers • Planners • Surveyors

## Right-of-Way Dedication

at the intersection of
Dover Lane NW and Sunny Lane NW
Located in
Albany, Oregon

ALL of that <u>D. R. Horton, Inc.-Portland</u> Tract described by Deed recorded in Document Number 2009-451917 in the Benton County, Oregon Deed Records on June 2, 2009.

REGISTERED
PROFESSIONAL
LAND SELSON

JULY 202
JOE J. GOTA
#58561LS

Renewel: /z/3//2011

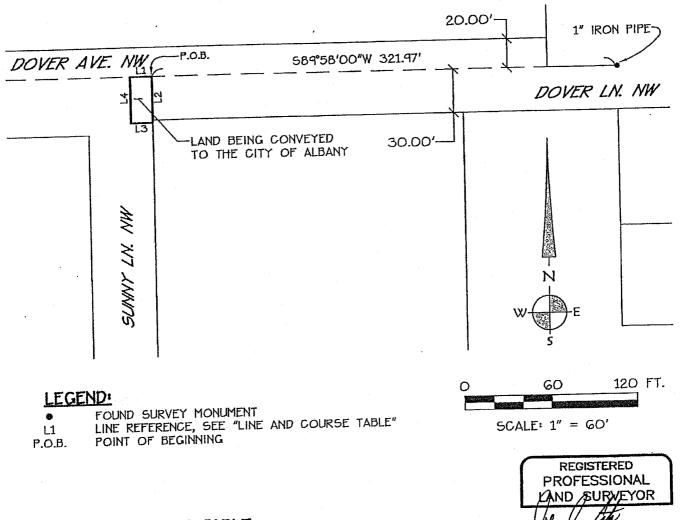
Benton Wood R-O-W Dedication File:titan/projects/10-12-b/surveying/documents/r-o-w dedication.doc By: JJC 07-20-10

# **Exhibit B**

# R-O-W EXHIBIT FOR THE


CITY OF ALBANY

NE 1/4 OF SEC. 35, T. 10 S., R. 4 W., W.M. IN THE CITY OF ALBANY, BENTON COUNTY, OREGON APRIL 26, 2010



# LINE AND COURSE TABLE:

Γ	LINE	BEARING	DISTANCE
$\vdash$	11	N89°58'00"E	15.00'
-	L2	500°16'30"E	31.68'
+	L3	589°58'00"W	15.00'
H	L4	NOO°16'30"W	31.68'





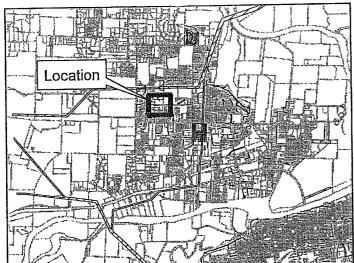
K & D ENGINEERING, Inc.

276 N.W. Hickory Street P.O. Box 725 Albany, Oregon 97321 (541) 928-2583

Date: 4/26/2010

Time: 10:29

Scale: 1=50 File: dwg\2010\10-12-b\12b-row-exhbt.dwg (lan)



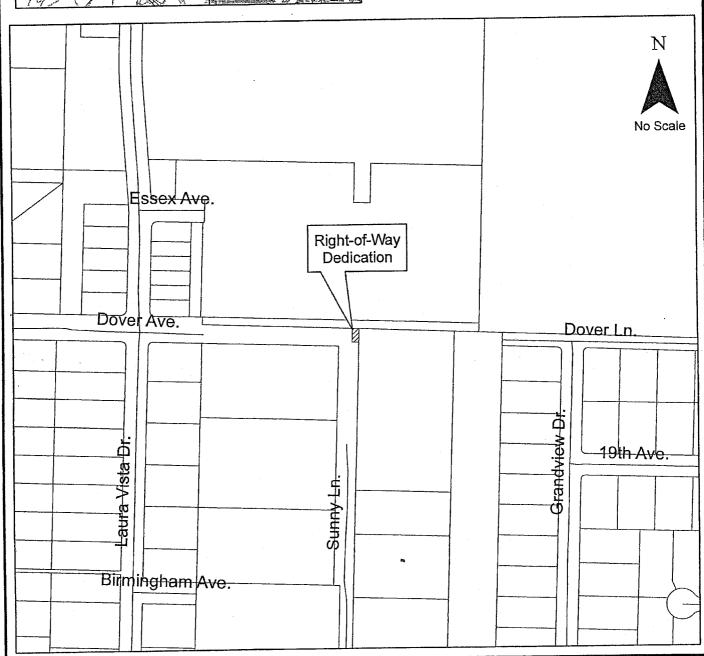
# **EXHIBIT C**

## 10SO4W35AD07200

A 15-foot by 31.68 foot right-of-way dedication for Dover Lane as part of the Benton Woods development.



Geographic Information Services



L:\Julieb\ArcMap Folder\Easement Exhibits\ROWDoverLnBentonWoods.mxd

### RESOLUTION NO. 5951

### A RESOLUTION ACCEPTING THE FOLLOWING RIGHT-OF-WAY DEDICATION DEED:

**Grantor** 

**Purpose** 

D.R. Horton, Inc. – Portland, A Delaware Corporation

Right-of-way dedication for Dover Lane as part of the Benton Woods Development

NOW, THEREFORE, BE IT RESOLVED by the Albany City Council that it does hereby accept this right-of-way dedication deed.

DATED AND EFFECTIVE THIS 13TH DAY OF OCTOBER 2010.

ATTEST:

#### **DEDICATION DEED**

KNOW ALL MEN BY THESE PRESENTS, that, **D. R. Horton, Inc. – Portland, a Delaware Corporation,** hereinafter referred to as the Grantor, does dedicate to the City of Albany for street and utility right-of-way purposes, all that real property situated in Benton County, State of Oregon, described as follows:

See legal description on attached Exhibit A, and maps on attached Exhibits B and C. Exhibits A, B, and C are attached herewith and made a part hereof this agreement.

and covenants that the Grantor is the owner of the above described property free of all encumbrances save and except reservations in patents and easements and other items of record, and will warrant and defend the same against all persons who may lawfully claim the same.

The deed granted herein is in consideration of \$1.00, receipt of which is acknowledged by the Grantor, and in further consideration of the public improvements to be placed upon said property and the benefits grantors may obtain therefrom. Nothing herein shall reduce or limit grantors obligation to pay any costs or assessments which may result from the improvements.

IN WITNESS WHEREOF, the Grantor has hereunto affixed their signature this 4 day of Sept, 2010.

GRANTOR: D. R. Horton, Inc. – Portland, a Delaware Corporation

Jimmy Luker - Dix. Pres + V. Pres
STATE OF Oregov) County of Washingtons. City of Portland
The foregoing instrument was acknowledged before me this day of, 2010, by
act and deed.
Notary Public for the State of Oregon My Commission Expires: LO (>7/>013
CITY OF ALBANY:
STATE OF OREGON ) County of Linn ) ss. City of Albany )
I, Wes Hare, as City Manager of the City of Albany, Oregon, pursuant to Resolution Number 5951 do hereby accept on behalf of the City of Albany, the above instrument pursuant to the terms thereof this day of, 2010.
City Manager
ATTEST:
City Clerk

OFFICIAL SEAL
KELLIE JO CREASEY
NOTARY PUBLIC OREGON
COMMISSION NO. 443505
MY COMMISSION EXPIRES OCTOBER 27, 2013

Engineers • Planners • Surveyors

## **Right-of-Way Dedication**

at the intersection of
Dover Lane NW and Sunny Lane NW
Located in
Albany, Oregon

ALL of that <u>D. R. Horton, Inc.-Portland</u> Tract described by Deed recorded in Document Number 2009-451917 in the Benton County, Oregon Deed Records on June 2, 2009.

PROFESSIONAL LAND JULY 202
JOE J. COTA #58861LS

Renawel: /Z/3//Zo//

Benton Wood R-O-W Dedication
File:titan/projects/10-12-b/surveying/documents/r-o-w dedication.doc
By: JJC
07-20-10

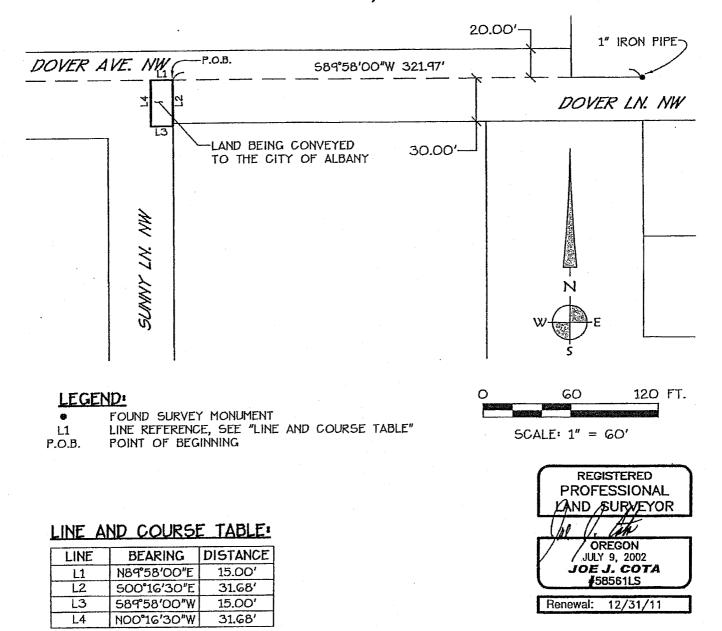
# **Exhibit B**

## R-O-W EXHIBIT FOR THE CITY OF ALBANY

LOCATED IN

NE 1/4 OF SEC. 35, T. 10 S., R. 4 W., W.M.
IN THE
CITY OF ALBANY, BENTON COUNTY, OREGON

APRIL 26, 2010



 $\mathbf{K}_{\mathrm{D}}$ 

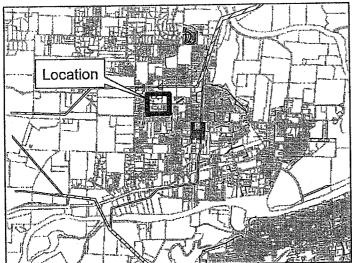
K & D ENGINEERING, Inc.

276 N.W. Hickory Street P.O. Box 725 Albany, Oregon 97321 (541) 928-2583 Date: 4/26/2010

Time: 10:29

Scale: 1=50

File: dwg\2010\10-12-b\12b-row-exhbt.dwg (lan)



# **EXHIBIT C**

## 10SO4W35AD07200

A 15-foot by 31.68 foot right-of-way dedication for Dover Lane as part of the Benton Woods development.



Geographic Information Services

