ORDINANCE NO. 5914

AN ORDINANCE PROCLAIMING THE ANNEXATION AND ZONING OF PROPERTY LOCATED AT 5188 COLUMBUS STREET SE; LINN COUNTY ASSESSOR'S MAP NO. 11S-03W-20; TAX LOT 1302 AND CONTAINING APPROXIMATELY 8.41 ACRES (FILE NOS. AN-01-18 AND ZC-01-18) AND SETTING A PUBLIC HEARING FOR THE REMOVAL OF TERRITORY FROM THE ALBANY RURAL FIRE PROTECTION DISTRICT

WHEREAS, the Albany Planning Commission held a public hearing on July 16, 2018, on the proposed annexation and zoning map amendment and recommended approval based on evidence presented in the staff report and testimony presented at the public hearing for City of Albany Planning Files AN-01-18 and ZC-01-18; and

WHEREAS, the Albany City Council held a public hearing on the same application on August 8, 2018, and determined that the proposed annexation is timely; and

WHEREAS, the Albany Development Code provides for the application of specific zoning districts upon annexation of territory under these circumstances; and

WHEREAS, a zoning district map and legal description for the subject property are provided in Ordinance Exhibits A and B, respectively; and

WHEREAS, the Findings of Fact, Conclusions of Law, and Conditions in the complete staff report to the Albany City Council, including attachments, dated July 9, 2018 (File AN-01-18 and ZC-01-18), are hereby adopted in support of this decision; and

WHEREAS, a public hearing will be held concerning the withdrawal of said territory from the Albany Rural Fire Protection District under the provisions of ORS 222.524.

NOW, THEREFORE, THE PEOPLE OF THE CITY OF ALBANY DO ORDAIN AS FOLLOWS:

<u>Section 1</u>: The territory described by attached Exhibit B is hereby proclaimed to be annexed to the City of Albany and zoned Residential Single Family – 5,000 square foot lot minimum (RS-5) and Open Space (OS).

<u>Section 2</u>: A public hearing on the matter of removal of the territory described in Exhibit B from the Albany Rural Fire Protection District will be held.

<u>Section 3</u>: A copy of the map showing the amendment to the Zoning Map shall be filed in the Office of the City Clerk of the City of Albany and the changes shall be made on the official City of Albany Zoning Map.

<u>Section 4</u>: A copy of the legal description of the affected property, attached as Ordinance Exhibit B, shall be filed with the Linn County Assessor's Office within 90 days after the effective date of this ordinance.

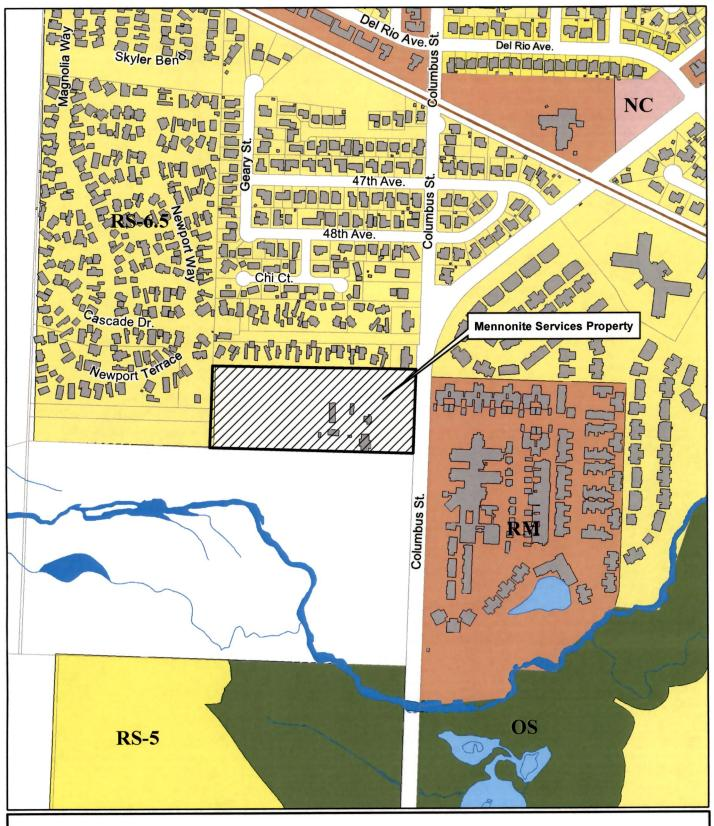
Section 5: This ordinance shall take effect 30 days after passage.

Passed by the Council: <u>August 8, 2018</u>	
Approved by the Acting Mayor: August 8, 2018	
Effective Date: <u>Septermber 7, 2018</u>	
4.200 n Cool	


Acting Mayor

ATTEST:

City Clerk



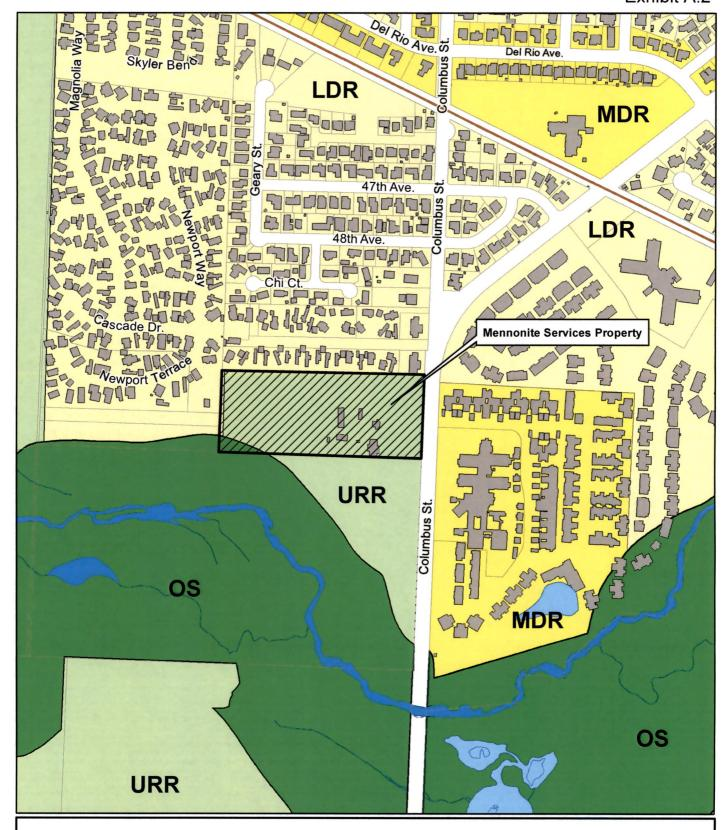
Location Map: 5188 Columbus Street SE




January 12, 2018

Planning Division

City of Albany - 333 Broadalbin St SW, Albany, Oregon 97321 (541) 917-7550



Comp Plan Designation: 5188 Columbus Street SE



June 28, 2018

Planning Division

City of Albany - 333 Broadalbin St. SW, Albany, Oregon 97321 (541) 917-7550

Engineers • Planners • Surveyors

Legal Description
Property to be Annexed into the City of Albany, Oregon
Tax Lot 1302 of Assessor Map 11S-03W-20

Beginning at a point on the east line of and North 0°20' East 14.69 chains from the southeast corner of the north half of the Robert Pentland Donation Land Claim 69 in Township 11 South, Range 3 West of the Willamette Meridian in Linn County, Oregon; thence North 0°20' East, along the east line of said Claim 69, a distance of 386.64 feet to a point that is North 0°20' East 2291.40 feet from the southwest corner of the Jordan S. Robinson Donation Land Claim 55; thence South 89°42' West 957.0 feet; thence South 0°20' West, parallel to the east line of said Claim 69, a distance of 386.64 feet, more or less, to a point that is 14.69 chains north of the south line of the north half of said Claim 69; thence Easterly 957.00 feet to the Point of Beginning.

REGISTERED PROFESSIONAL LAND SURVEYOR

> OREGON JULY 9, 2002 JOE J. COTA 58561

RENEWS: 12/31/17

IN

LINN COUNTY, OREGON AUGUST 29, 2018

